
ENVISIONING A REGIONAL TRAIL NETWORK


Presentation to Atlanta Business Roundtable May 18, 2017

"WALK. BIKE. THRIVE!"

A REGIONAL FRAMEWORK + SUPPLEMENTAL REPORTS

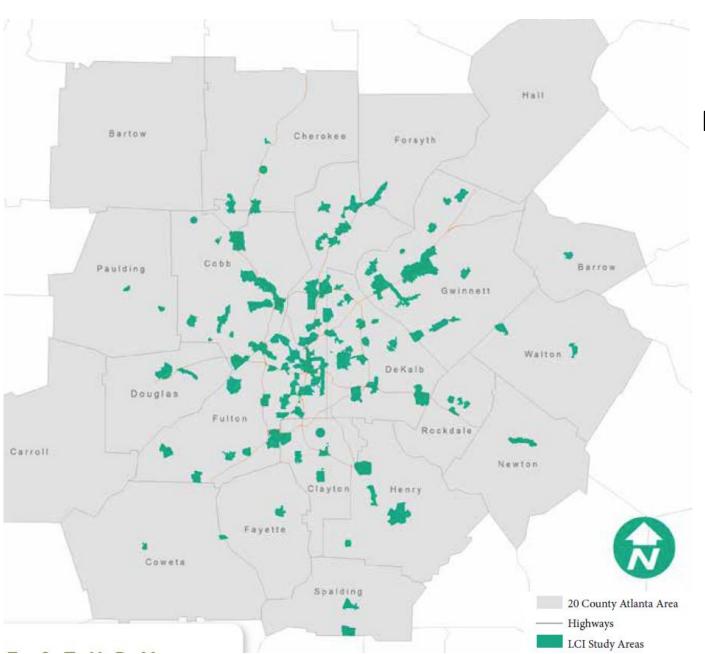













Regional Trails and the Relationship to the Livable Centers Initiative (LCI) Program

State Farm Campus (Sandy Springs)



Regional Trails
Support the
Region's Economic
Competitiveness
and Quality of Life

Suwanee Town Center



REGIONAL TRAIL REPORT

UNDERSTANDING BENEFITS OF A REGIONAL TRAIL SYSTEM

Benefits of a Regional Trail System	
26,261,000	MORE WALK AND BIKE TRIPS
\$1,440,000	HEALTHCARE COST SAVINGS
\$616,000	REDUCED VEHICLE EMISSION COSTS
\$2,209,000	REDUCED TRAFFIC CONGESTION COSTS
\$4,050,000	REDUCED VEHICLE CRASH COSTS
\$2,761,000	REDUCED ROAD MAINTENANCE COSTS
\$10,493,000	HOUSEHOLD VEHICLE OPERATION SAVINGS
\$21 million	IN TOTAL BENEFITS TO THE ATLANTA REGION PER YEAR

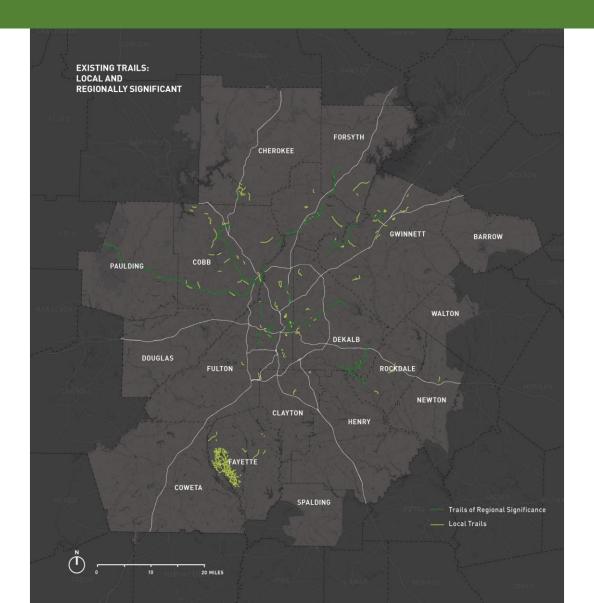




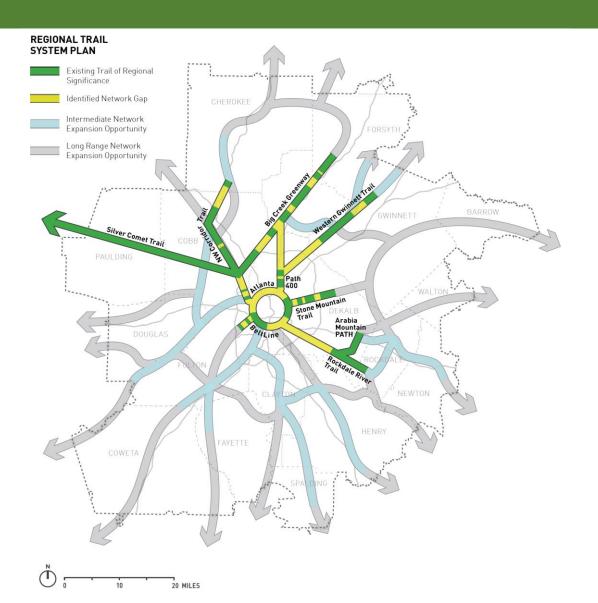




EXISTING NETWORK STRONG BUT DISCONNECTED FOUNDATION

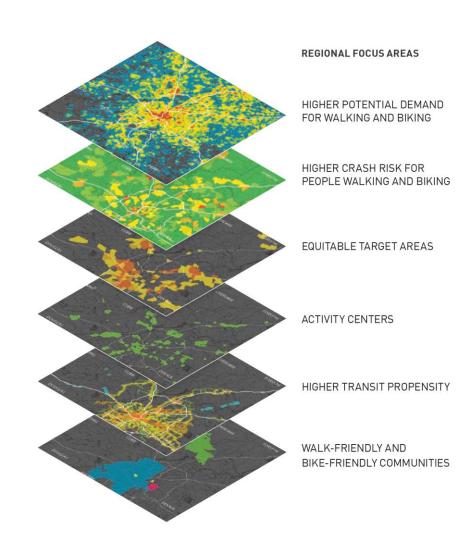


FUTURE NETWORK CONNECTING EVERY CORNER OF THE REGION



DEVELOPING A TRAILS PROGRAM USING DATA FOR IMPACTFUL DECISIONMAKING

- Does the project assist with meeting the goal of having at least one regionally significant trail in every county in the region?
- Does the project improve trail access to or within at Equitable Target Area?
- Does the project connect to an existing Trail of Regional Significance?
- Does the project connect to an Activity Center or High Demand Area?
- Does the project connect to a federal, state, or local park?



Questions and Comments?

John Orr Manager, Transportation Access and Mobility Division

jorr@atlantaregional.com